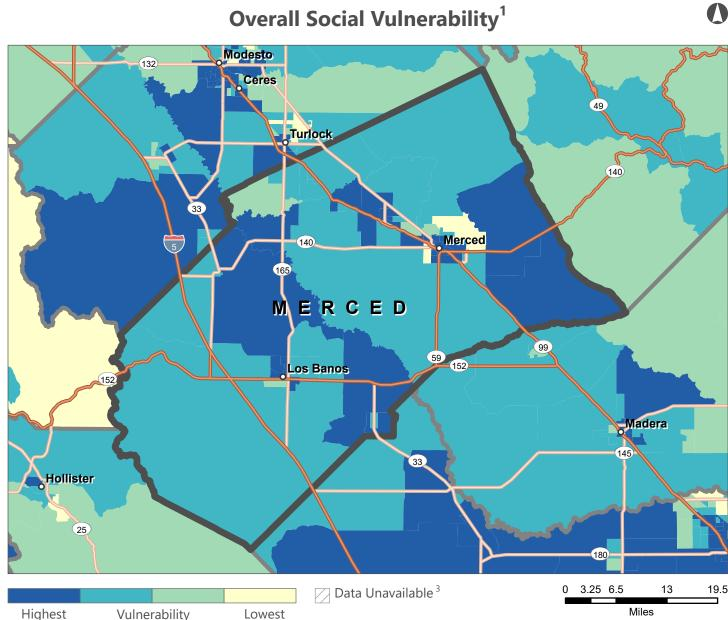
## **CDC/ATSDR Social Vulnerability Index 2020**

MERCED COUNTY, CALIFORNIA



Highest (Top 4th)

OR

CA

Lowest (Bottom 4th)

community's capacity to prepare for sixteen census-derived factors into and respond to the stress of **four themes** that summarize the hazardous events ranging from extent to which the area is socially natural disasters, such as tornadoes vulnerable to disaster. The factors or disease outbreaks, to humancaused threats, such as toxic chemical spills. The **CDC/ATSDR Social** characteristics, housing, language **Vulnerability Index (CDC/ATSDR** ability, ethnicity, and vehicle access. **SVI 2020)<sup>4</sup> County Map** depicts the

Social vulnerability refers to a county. CDC/ATSDR SVI 2020 groups include economic data as well as data regarding education, family characteristics, housing, language Overall Social Vulnerability combines social vulnerability of communities, at all the variables to provide a census tract level, within a specified comprehensive assessment.



Agency for Toxic Substances and Disease Registry

(SVI 2020)<sup>2</sup>

NV

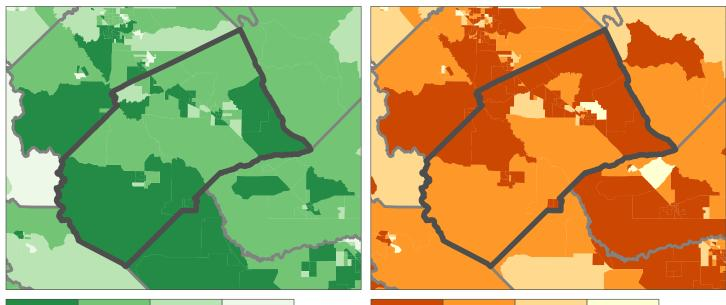
UT

## G R A S P

Geospatial Research, Analysis, and Services Program

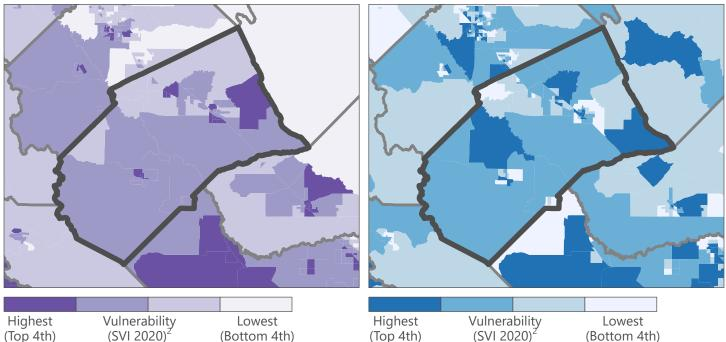
### CDC/ATSDR SVI 2020 - MERCED COUNTY, CALIFORNIA

Socioeconomic Status<sup>5</sup>



Highest Vulnerability Lowest (Top 4th) (SVI 2020)<sup>2</sup> (Bottom 4th)

Racial and Ethnic Minority Status<sup>7</sup>



Data Sources: <sup>2</sup>CDC/ATSDR/GRASP, U.S. Census Bureau, Esri® StreetMapTM Premium. Notes: <sup>1</sup>Overall Social Vulnerability: All 16 variables. <sup>3</sup>Census tracts with 0 population. <sup>4</sup>The CDC/ATSDR SVI combines percentile rankings of US Census American Community Survey (ACS) 2016-2020 variables, for the state, at the census tract level. <sup>5</sup>Socioeconomic Status: Below 150% Poverty, Unemployed, Housing Costs Burden, No High School Diploma, No Health Insurance. <sup>6</sup>Household Characteristics: Aged 65 and Older, Aged 17 and Younger, Civilian with a Disability, Single-Parent Household, English Language Proficiency. 7Race/Ethnicity: Hispanic or Latino (of any race); Black and African American, Not Hispanic or Latino; American Indian and Alaska Native, Not Hispanic or Latino; Asian, Not Hispanic or Latino; Native Hawaiian and Other Pacific Islander, Not Hispanic or Latino; Two or More Races, Not Hispanic or Latino; Other Races, Not Hispanic or Latino. <sup>8</sup>Housing Type/Transportation: Multi-Unit Structures, Mobile Homes, Crowding, No Vehicle, Group Quarters. Projection: NAD 1983 California Teale Albers.

References: Flanagan, B.E., et al., A Social Vulnerability Index for Disaster Management. Journal of Homeland Security and Emergency Management, 2011. 8(1). CDC/ATSDR SVI web page: https://www.atsdr.cdc.gov/placeandhealth/svi/index.html.



# **CDC/ATSDR SVI Themes**



Household Characteristics<sup>6</sup>

Highest (Top 4th) Vulnerability (SVI 2020)<sup>2</sup>



### Housing Type/Transportation<sup>8</sup>